New England Aqua Ventus I

DOE Advanced Technology
Demonstration Program for
Offshore Wind

March 18, 2019

FAID

by


Dr. Habib Joseph Dagher, PE,
Exec. Director ASCC
Offshore Wind Project Leader
hd@maine.edu +1 (207) 581-2138

Dr. Anthony Viselli, P.E.

Design Manager

anthony.viselli@maine.edu.





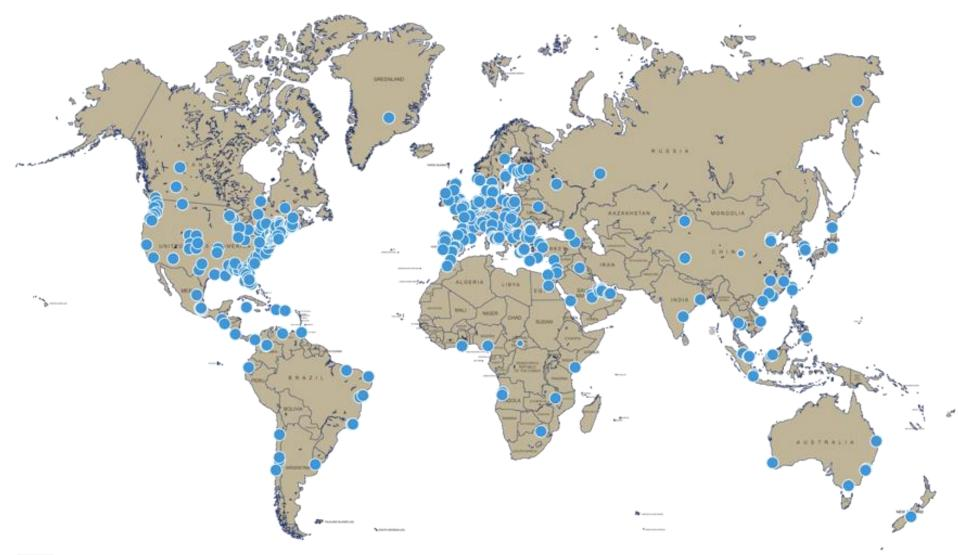


Bringing Advanced Materials into Construction






ASCC Partners and Clients












The W2 Wind-Wave Basin





Additional Capacity Needed to Heat Homes and Electrify Transportation = 5 GW

Maine Leads in Economic Potential for Offshore Wind Along the East Coast

Offshore Wind Economic Potential

| State | Economic Potential (in gigawatts [GW]) |
|---------------|--|
| Maine | 65 |
| Massachusetts | 55 |
| Rhode Island | 16 |
| Virginia | 4 |
| New Hampshire | 2 |
| New York | 1 |
| Connecticut | 1 |



An Assessment of the Economic Potential of Offshore Wind in the United States from 2015 to 2030

Philipp Beiter, Walter Musial, Levi Kilcher, Michael Maness, and Aaron Smith National Renewable Energy Laboratory

Related Data: https://data.nrel.gov/submissions/67

NREL is a national laboratory of the U.S. Department of Energy Office of Energy Efficiency & Renewable Energy Operated by the Alliance for Sustainable Energy, LLC

This report is available at no cost from the National Renewable Energy Laboratory (NREL) at www.nrel.gov/publications.

Technical Report NREL/TP-6A20-67675 March 2017

Contract No. DE-AC36-08GO28308



Floating Technology Roadmap

Phase 1: (2008-2012)

Modeling & 1:50 scale Lab Work

Phase 2: (2013-2014)

Deployed 1:8 Scale Project





Phase 3: (2014-2022)


Aqua Ventus I: Build 12 MW demonstration project to prove out the technology full scale

Phase 4: (2024)

Commercial scale projects



Phase 1: Design and Modeling





Phase 2: 1/8 Scale Project Operating at Sea

Heavily instrumented pilot unit operated for 18 months at sea






- Experienced 40 scaled 50 to 500year return period storms:
 - ✓ Max nacelle acceleration < 0.2g
 </p>
 - ✓ Max heel angle < 7degrees
 </p>
- Results validated design






VolturnUS 1:8 Launch

1,600 Attended on May 31, 2013



Tow-Out Testing, Penobscot Bay





Castine, Maine (2013-2014) 60 Onboard Sensors



50-Year Return Period Storm

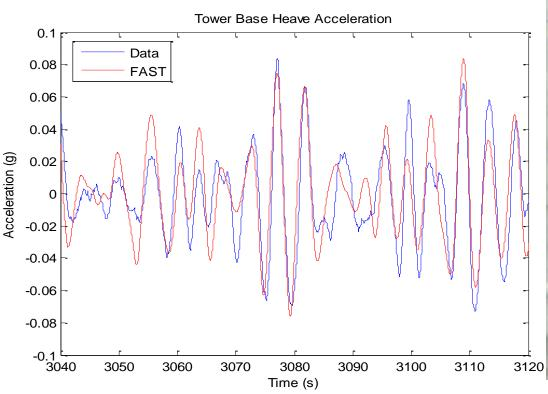


Lessons from VolturnUS 1:8 Pilot Deployment

Validation of Technology Performance

Saw forty scaled 50 to 500-year return period storms:

- √ Max nacelle acceleration < 0.2g
 </p>
- ✓ Max heel angle < 7degrees







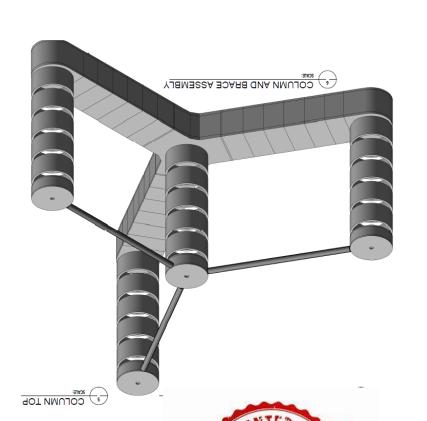
Phase 3: New England Aqua Ventus I

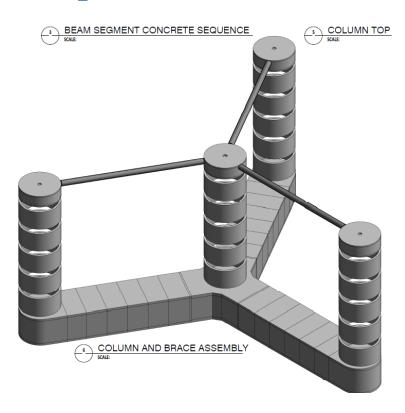
- 1. 12 MW demonstration projec
- 2. Site control State waters
- Environmental and ecological data collected
- 4. 15 years metocean data
- Geophysical investigations completed
- 6. 100% FEED approved by ABS
- 7. \$40 Million grant from US DOE

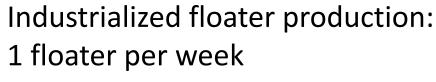




Easier to Build than a Bridge: Built Like a Bridge, Upside-Down







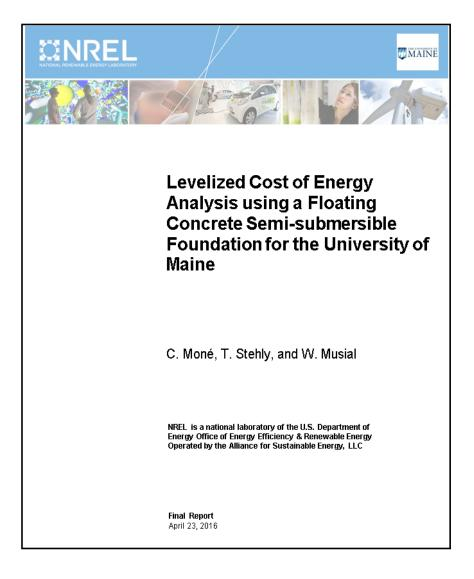
7 Issued Patents



NREL Cost Reports (2016, 2018)

 "... the LCOE for utilityscale projects using the UMaine concrete hull could be reduced to

7.7 cents/kWh."





Environmental and Geophysical Studies

Extensive ecological, geotechnical, and cultural studies have been completed:

Benthos: 2010-13, 2015

• Fish: 2010-15

Marine Mammals: 2010-15

Birds: 2010-15

Bats: 2010-13, 2015

Noise and Vibration: 2011, 2013

Electromagnetic Fields: 2011, 2013

Geophysical: 2010, 2013, 2015


Terrestrial: 2014

Aesthetics/Visual: 2013

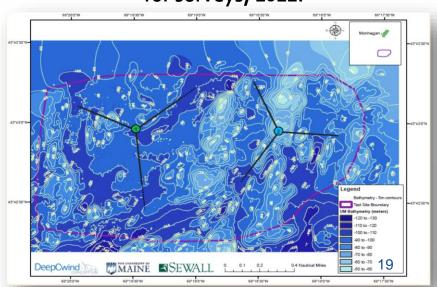
Cultural/Historic: 2010, 2014, 2015

Seismic surveys







Ecological surveyor deploying equipment for surveys, 2012.



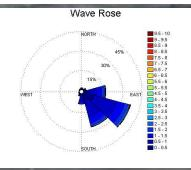
15 Years of Metocean Data Collected



- Waves
- Wind
- Currents
- Temp, pressure
- Land-based LiDAR on Monhegan (2014)
- DeepCLiDAR









Aqua Ventus I - Schedule

2019 Design, permitting

2020 Financial Close

2021 Construction

2022 Grid connection

5 Years Monitoring







Feb 28, 2019 Portland Press Herald Composites Center

